

## Healthy and Safe Neighborhoods

Lindsey Bullen, Denine Cheesman Diane Patterson, Abby Tesfaye











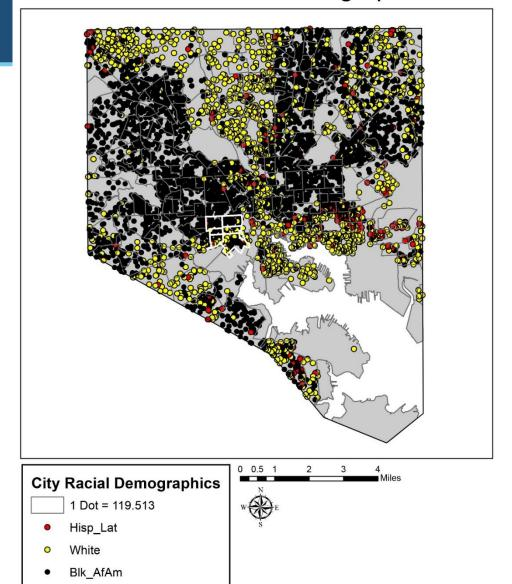


# Variables

- Demographics race, income, vacancies
- Crime density, type, time of day
- Street conditions trash, lights, tree canopy

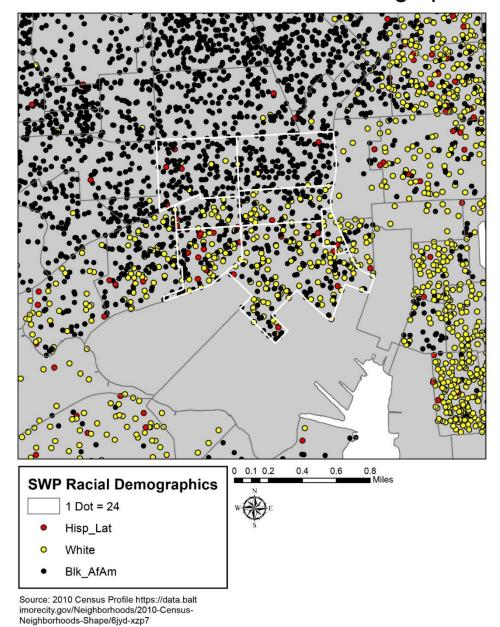


#### Baltimore Racial Demographics



Source: 2010 Census Profile https://data.balt imorecity.gov/Neighborhoods/2010-Census-Neighborhoods-Shape/6jyd-xzp7


#### Southwest Baltimore Racial Demographics





#### Baltimore Median HH Income






#### Southwest Baltimore Median HH Income



# PALS

#### Baltimore Vacancies



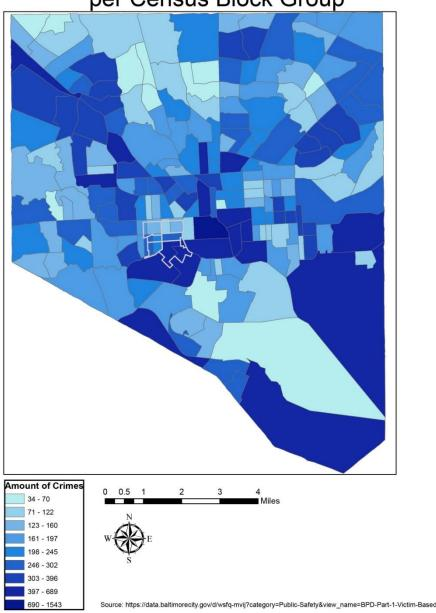


#### Southwest Baltimore Vacancies

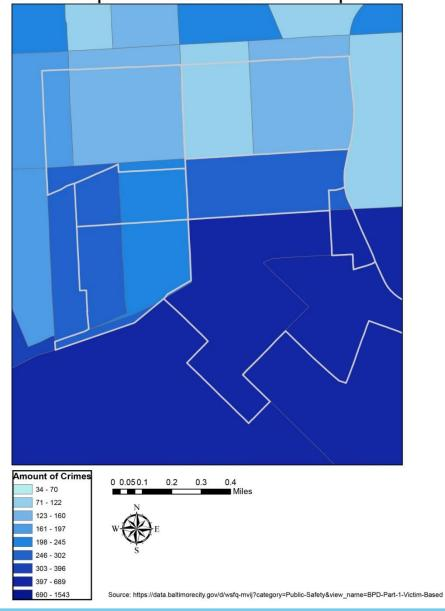




Baltimore Crime in 2014 per Census Block Group



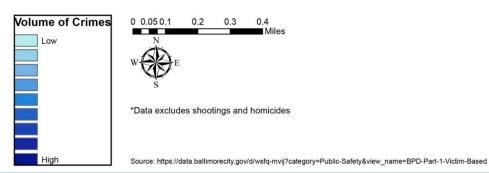
Southwest Baltimore Crime in 2014 per Census Block Group




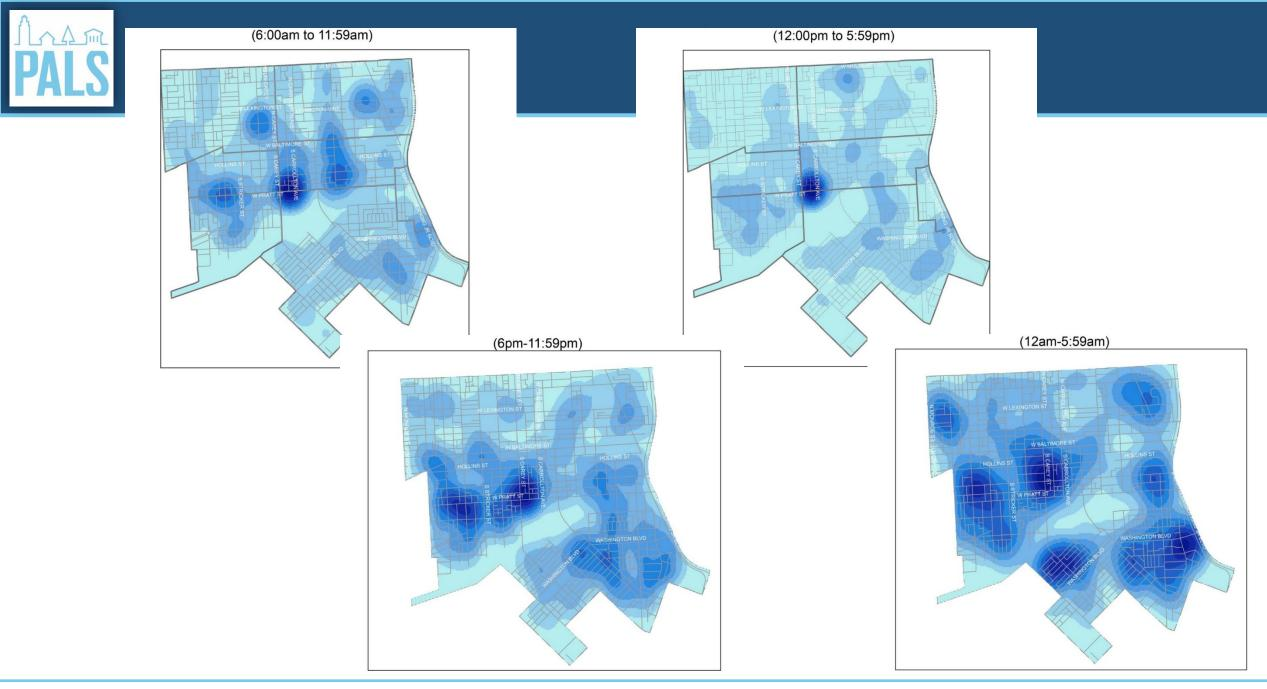


### Density of Crime in Southwest Baltimore- 2014



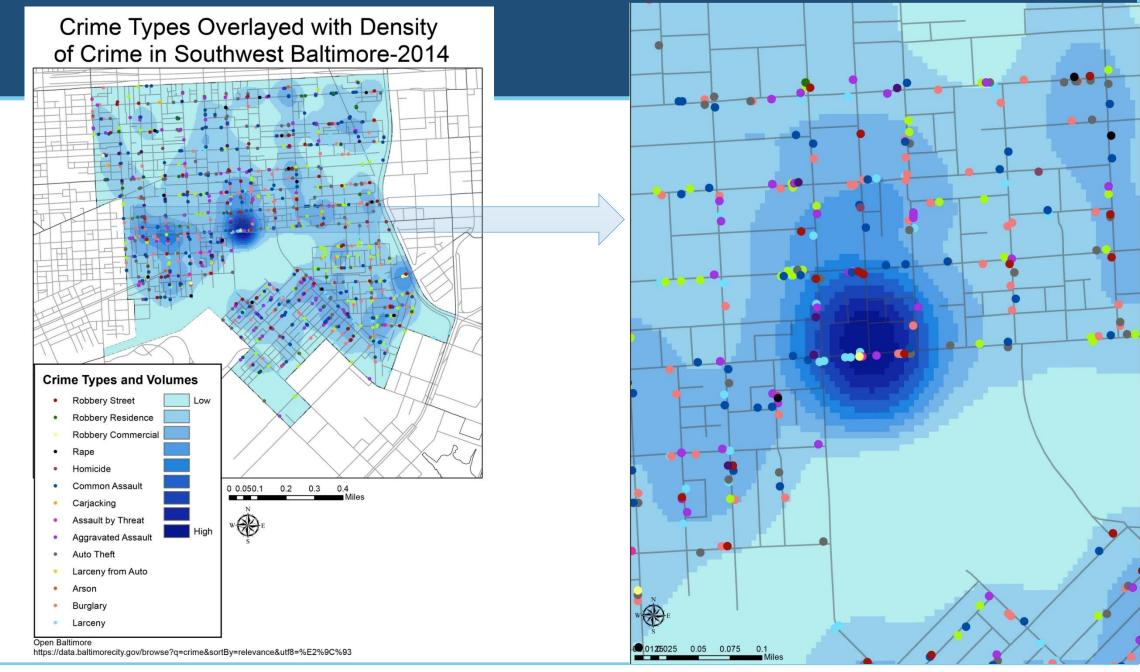






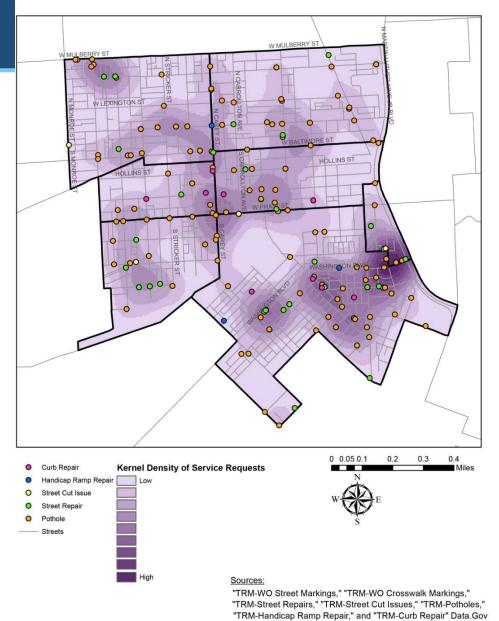
National Center for Smart Growth | The University of Maryland, College Park







#### **Southwest Baltimore 311 Street Condition Service Requests**

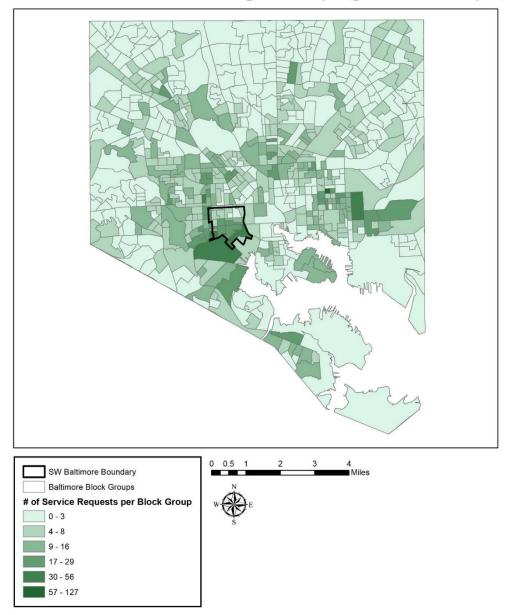


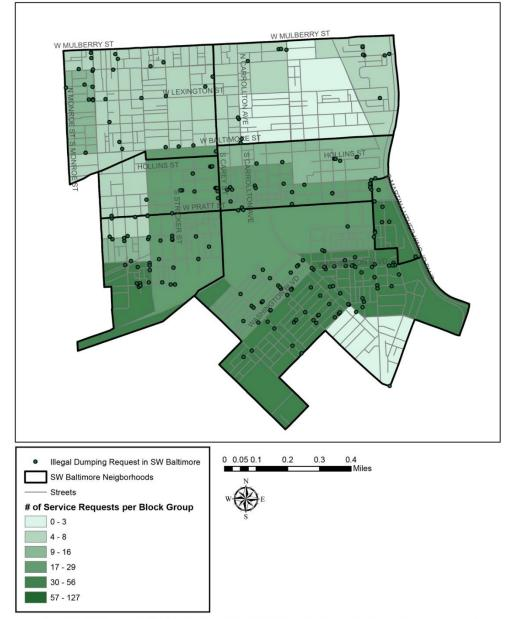


City of Baltimore 311 Service Requests, last updated April 09 2015.



#### Southwest Baltimore 311 Illegal Dumping Service RequestsSouthwest Baltimore 311 Illegal Dumping Service Requests





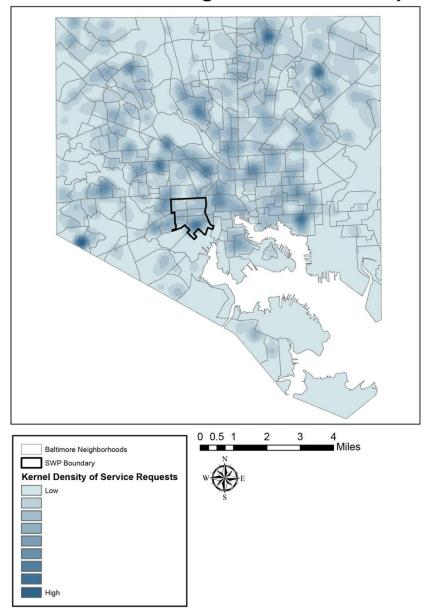
Source: "HCD-Illegal Dumping" Data.Gov City of Baltimore 311 Service Requests, last updated April 09 2015.

Sources: Illegal Dumping Sites: Data.Gov City of Baltimore 311 Service Requests, last updated April 09 2015.




#### **Baltimore 311 Street Light Out Service Requests**

#### Southwest Baltimore 311 Street Light Out Service Requests







Source: "BGE-StLights Out" Data.Gov City of Baltimore 311 Service Requests, last updated April 09 2015.

Source: "BGE-StLights Out" Data.Gov City of Baltimore 311 Service Requests, last updated April 09 2015.



# Conclusions, Recommendations, Next Steps

There are areas of prosperity where Baltimore can focus investment

There are areas of distress where Baltimore can focus intervention

SWP should use GIS to identify where to send resources

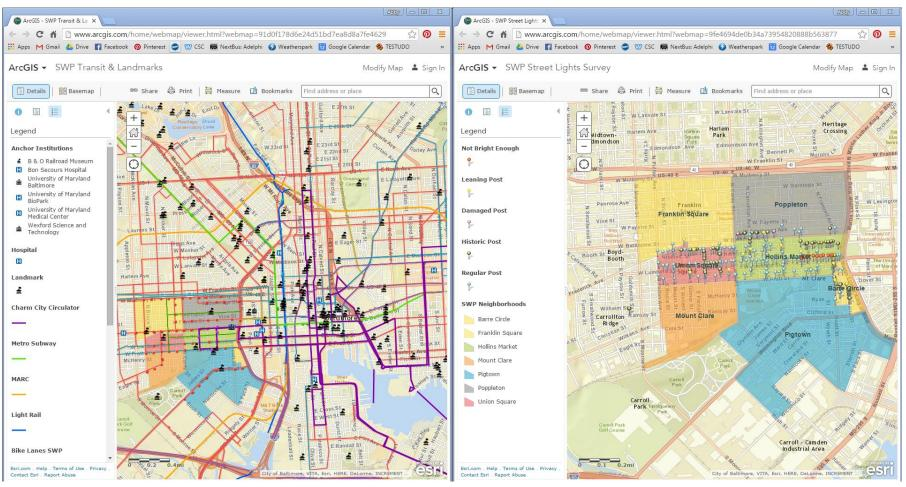
Baltimore should promote connectivity

Map geographic boundaries that limit connectivity and isolate Southwest Baltimore

Use crowdsourcing and online mapping to update street conditions



# Online Mapping Examples....



http://www.arcgis.com/home/webmap/viewer.html?webmap=91d0f178d6e24d51bd7ea8d8a7fe4629

http://www.arcgis.com/home/webmap/viewer.html?webmap=9fe4694de0b34a73954820888b563877

http://www.arcgis.com/home/webmap/viewer.html?webmap=2983a92918e24f758d78c43f4be9b755&extent=-76.6567,39.2765,-76.6143,39.2965